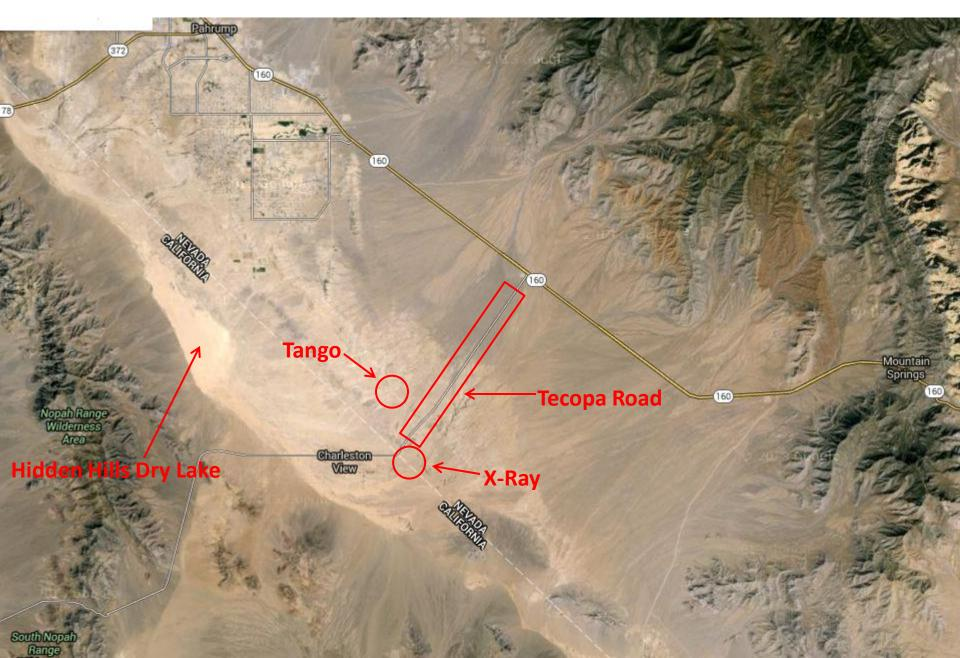
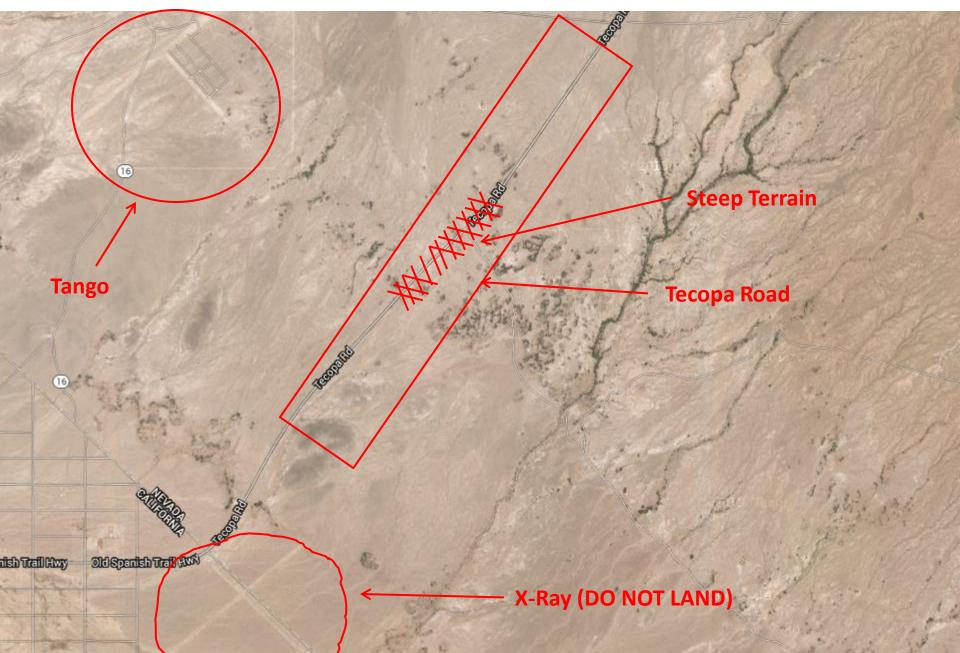
# Hidden Hills Complex

- The Hidden Hills Complex is composed of three LZ's. All of these LZ's are in the same general area.
  - Tecopa Road (Primary)
  - Hidden Hills Airstrip Tango (Secondary)
  - Hidden Hills Airstrip X-ray (Unusable)

### **Hidden Hills Complex**



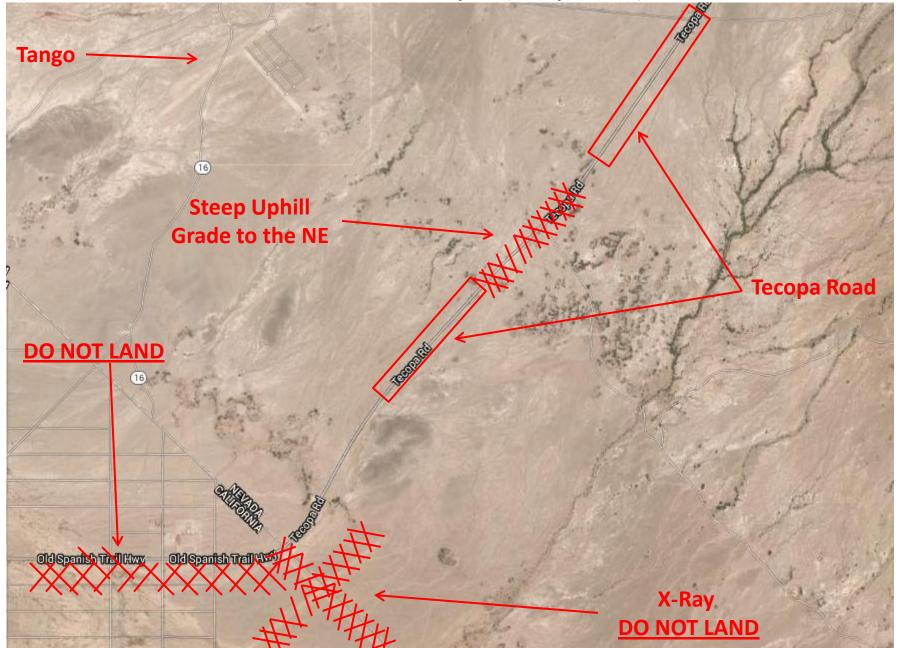
### Hidden Hills Complex



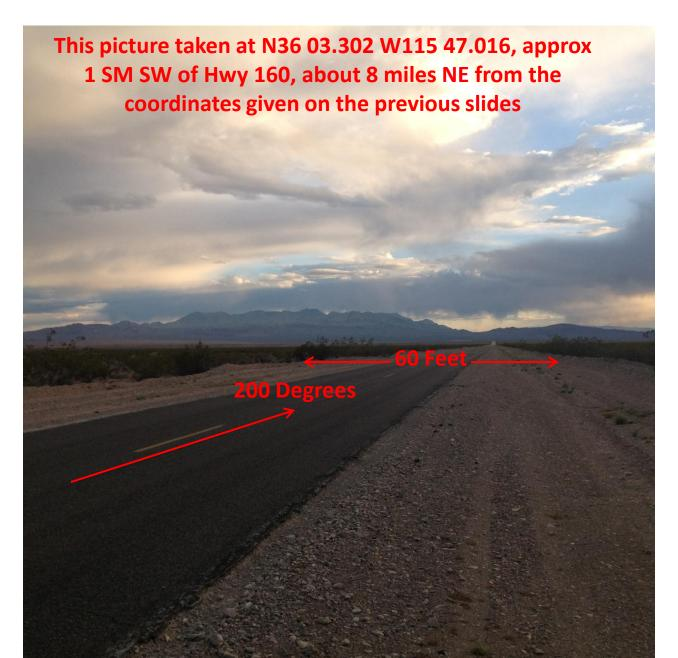
## Tecopa Road

- N35 59.210 W115 50.720
- Field Elevation: 3192 ft
- Rwy: 02/20 (60 ft Wide)
  - Coordinates were taken approx 1 SM NE of X-Ray
  - Road generally slopes upward to the NE from X-Ray to Hwy 160
  - Most of the road NE of X-Ray all the way to Hwy 160 is landable with a few exceptions
    - No reflectors, but avoid sparely placed road signs and mile markers
    - Avoid sections of the road where it has been cut through rolling terrain. Where these cuts exist, the terrain tappers from the higher terrain to the lower road surface, constricting the space available for the glider wings to safely pass. Use portions of the road where the terrain appears flat on both sides of the road.
    - The Old Spanish Trail Highway (California side), west of X-Ray, is <u>un</u>suitable for landing due to power lines crossing the road in several places
  - There is room to safely push the glider onto the shoulder after landing
  - Road is sparsely traveled
- Aero Retrieve: No
- Ground Retrieve: Yes
  - Minimum ETA: 1 + 15 hours From Jean

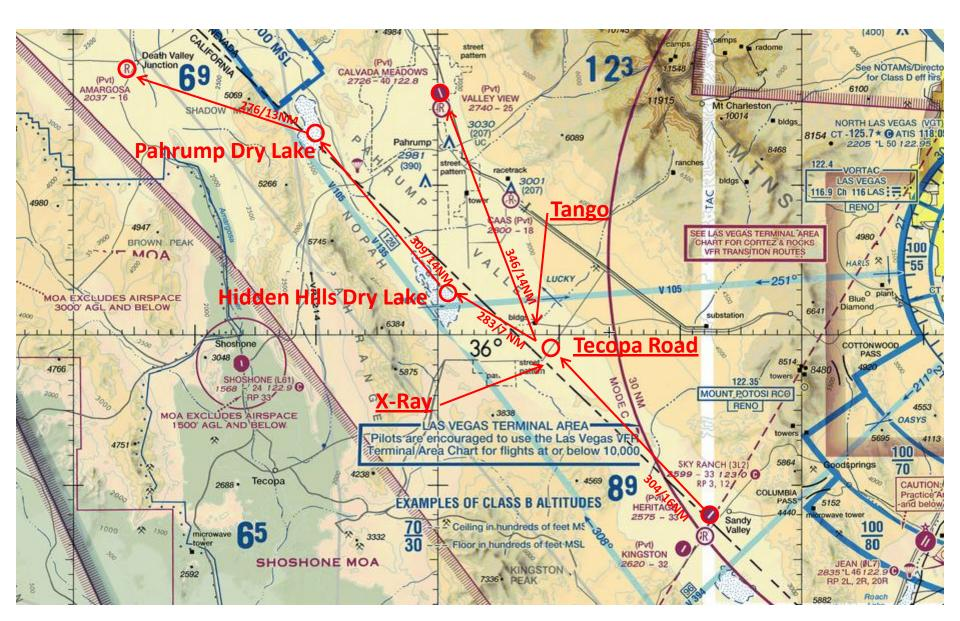
Hidden Hills Complex (Tecopa Road)



Hidden Hills Complex (Tecopa Road)



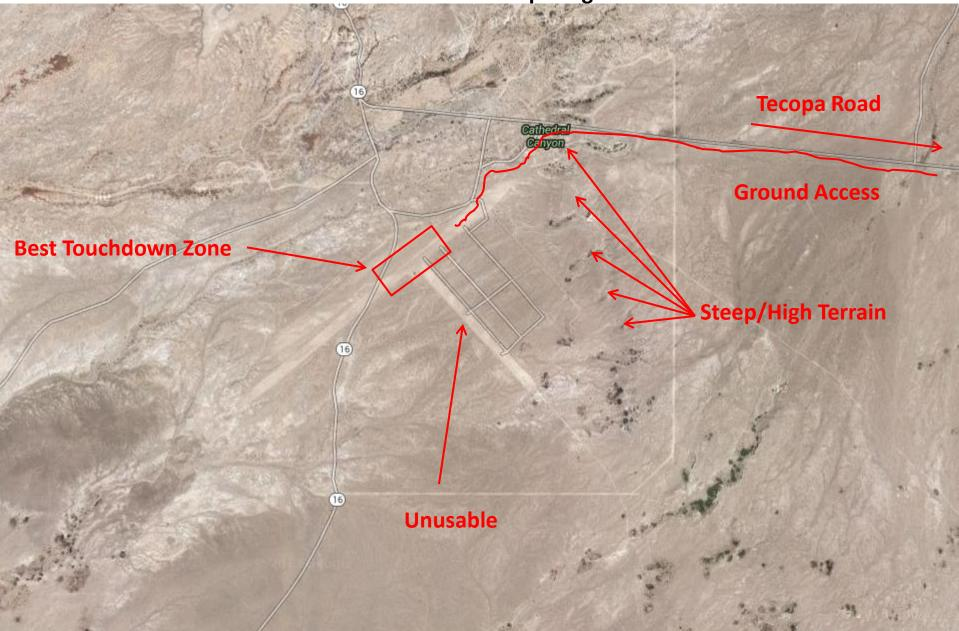
#### Hidden Hills Complex (Tecopa Road) VFR Sectional



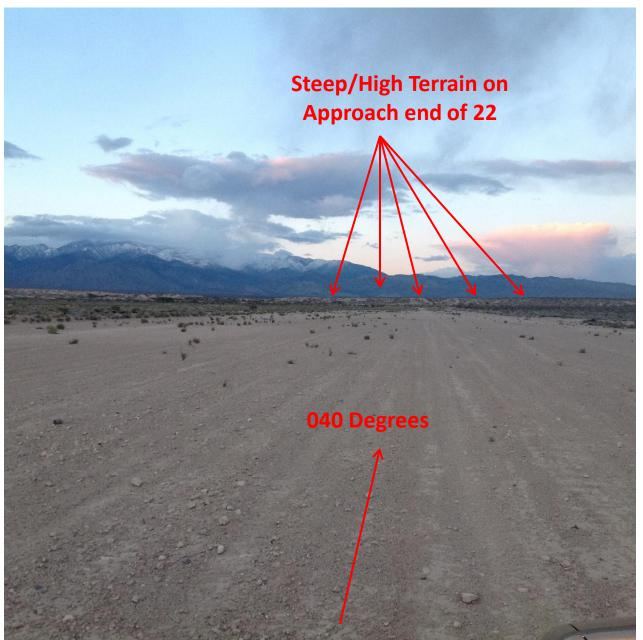
# Hidden Hills Airstrip Tango

- N36 00.303 W115 51.890
- Field Elevation: 2782 ft
- Rwy: 04/22 (Caution for High Terrain on Approach End of Rwy 22)
  - Rwy 13/31 is unusable
  - Best runway conditions exist 400 ft NE and 400 ft SW of the runway intersection
  - Touch down with your main gear in the tire tracks, NOT between tire tracks. Between tire tracks will be a rougher landing
- Aero Retrieve:No
- Ground Retrieve: Yes
  - Minimum ETA: 1 + 15 + hours from Jean
  - Ground access is possible, but the access road is rough and may cause problems for the glider trailer

### Hidden Hills Airstrip Tango



### Hidden Hills Airstrip Tango



## Hidden Hills Airstrip X-Ray

- N35 58.250 W115 51.350
- Field Elevation: 2600 ft
- Rwy: 04/22, 13/31 (CAUTION! UNUSABLE due to rocks, bushes, gopher mounds and trash on the runways)

#### Hidden Hills Airstrip X-Ray

